



CORPORATE INFORMATION

Bassari Resources Limited is an Australian ASXlisted company focused on discovering and developing multi-million ounce gold deposits in the Birimian Gold Belt, Senegal, West Africa.

FAST FACTS

ASX Code BSR

Issued Capital 2,304,221,633 No of shareholders 2,316 Top 20 36%

INVESTMENT HIGHLIGHTS

Mineral tenements over approximately 312km² of prospective Birimian Gold Belt, Senegal.

- Makabingui Gold Project Feasibility Study –
 Initial high grade open pit project of 1Mt at 5.7g/t for 174,000 oz production inventory, \$678/oz cash cost, US\$90m pre Capex after tax cash flow in first three years, and expansion anticipated from underground and infill drilling of 8km Makabingui South zone.
- Makabingui Gold Project Mineral Resource (Prepared and disclosed under JORC Code 2004 and remains unchanged) 1 Moz in 11.9 Mt at 2.6 g/t gold (0.5 g/t cut-off):
 - Indicated: 336,000 oz in 2.6 Mt at 4.0g/t
 - Inferred: 669,000 oz in 9.3 Mt at 2.2g/t
- Makabingui Gold Project open pit JORC 2012 Probable Ore Reserve:
 - 158,000 oz in 0.86 Mt at 5.7 g/t
- Senegal, stable democracy since 1960.
- Well located tenements in a +60M ounce gold province hosting world class deposits.
- Multiple prospects identified along 60km of partially drilled mineralised strike.

BOARD AND MANAGEMENT

Alex Mackenzie

Executive Chairman

Peter Spivey

Director Ian Riley

Director & Company Secretary

CONTACT US

Bassari Resources Limited (ACN 123939042)

Suite 1204, 530 Little Collins Street, Melbourne, Victoria, 3000, Australia

T: +61 3 9629 9925

Email: admin@b&sari.com.au
Website: www.BassariResources.com

7 October 2019

AMENDED MAKABINGUI GOLD PROJECT UPDATE

The Directors are pleased to report on significant developments in relation to our Makabingui gold project.

Camp Construction and Rehabilitation

- The haul road construction from the plant to the mining area is well underway with 13 kms now cleared.
- The Douta Clinic and its medical equipment have been completed (see Appendix A).
- The housing capacity at the camp is being extended to 200 from the present 114 (see Appendix B).
- The mess extension has been completed (see Appendix C).
- Procurement completed of five Toyota pickups and a bus (see Appendix D).
- The upgrade of the workshop was completed and is operational.
- Major components of the processing plant including ball mills, screens, cyclones and agitators have been ordered and payments made. We await the delivery of a number of containers to the Port of Dakar. The first container arrived on 8 September and was delivered to the mine site on 15 September.
- The pre-mining grade control drilling contract has been awarded to AMS Drilling with drilling of Pits one and two to commence this month.

Whilst this development work progressed, our exploration team completed a detailed review of the numerous anomalous gold extensions to the Makabingui one million ounce gold resource grading 2.6 g/t contained within the 122 sq km exploitation permit.

Exploration Developments

Our exploration team has completed a detailed review of the anomalous gold extensions to the Makabingui deposit. This work has discovered a number of gold extensions to the present known deposit, and significant gold anomalies throughout the entire permit (see map Appendix E).

1. Makabingui Project

Recent work has identified several encouraging gold prospects in and outside the current pit shell of Pits 1, 2, 3 and 4. With further drilling, it is planned to convert these prospects into a resource and to increase reserves.

(See ASX announcement 26 June 2014)

- **Pit 1** this deposit of 110,000 of proven oz at 7.6 g/t is still open to the north and at depth. In addition, drilling has exposed underground potential.
- Pit 2 this deposit of 51,000 oz at 3.8 g/t is still open to the south and at depth.
- Pit 3 this deposit of 5,000 oz at 3.1 g/t is open on strike and at depth.
- Pit 4 this deposit of 13,000 oz at 5.9 g/t is open on strike and at depth

2. Makabingui East Prospect – New Gold Discovery

This prospect covers an area of 32 sq km and contains high termite geochemical gold value assayed samples including 4380 ppb and 5760 ppb (JORC Table 1).

Mineralised zones with encouraging rock chip assay results including 3.5 g/t Au, 4.2 g/t Au, 6.7 g/t Au and 7.4 g/t Au, (ASX Announcements 10-09-2018 and 28-11-2018) were also identified at 800 metres to the east of the actual open pit 2 location.

A Reverse Circulation (RC) drilling program totalling 2,000 metres in 40 holes on a 50 x 25 metre grid, has been proposed for follow-up.

The objective of the drilling is to delineate additional inferred resources for the Makabingui gold project. In addition, 5,000 metres of Rotary Air Blast (RAB) drilling program is proposed to follow up the high and structured geochemical values coinciding with geophysical structures.

3. Makabingui South Prospect

The geological review has highlighted the intersections between the main Makabingui/Lafia shear and the secondary ENE structures (aeromagnetic survey) as strong targets to advance the prospect.

Follow-up RC drilling has been proposed. The objective of the drilling is to delineate inferred resources.

In addition, a 5,000 metre program of RAB is proposed to follow up the extension south of the pit 1 and pit 2 mineralised lodes.

4. Douta Prospect

The Douta prospect covers an area of 32 sq km and contains high termite geochemical gold value assay samples including 2495 ppb, 3300 ppb and 10001 ppb (Table 1). This prospect contains a measured resource approximating 20,000 ounces (ASX announcement 14 August 2009) of coarse surface gold indicating the presence of an underlying hard rock gold source.

A 5,000 metre program of RAB is proposed to follow up the high and structured geochemical values coinciding with geophysical structures and generate RC drill targets. Taken in conjunction with the 12 km of strike already identified at Makabingui South, the Directors are confident the Makabingui area will emerge as a multi-million ounces major gold zone.

In addition to the high prospectivity, is the potential to convert major gold anomalies at the Company's Moura permit. Proposed drilling programs have been designed at Konkouto Hill and Konkouto North to deliver mineral gold resource ounces by targeting gold extensions at depth.

To highlight the potential of the Makabingui Gold Project, we attach Appendix E which shows the large anomalous zones within the permit and the high prospectivity to expand on this major gold area:

- A map of the 122 sq km exploitation permit highlighting (in red) the vast gold zones where drilling and soil sampling have indicated the presence of anomalous gold throughout the entire permit, in addition to the Makabingui one million ounces.

About Bassari

Melbourne – based West African gold developer Bassari Resources Limited (ASX:BSR) has a strategic portfolio of exploration and exploitation permits focussed on the Birimian Gold Belt in Senegal. The permits cover an area of 312 km2 with 60km of strike along the two adjoining permits. The permits are located within the Keneiba Inlier which is a +60M ounce gold region. Bassari's vision is to discover and delineate gold resources which can be developed into profitable operations.

Forward-Looking Statement

This release may include forward-looking statements. Forward-looking statements include, are not necessarily limited to, statements concerning Bassari Resources Limited planned operation program and other statements that are not historic facts. When used in this document, the words such as "could", "plan", "estimate", "expect", "intend", "may", "potential", "should" and similar expressions are forward-looking statements. Although BSR believes its expectations reflected in these are reasonable, such statements involve risks and uncertainties, and no assurance can be given that actual results will be consistent with these forward-looking statements. BSR confirms that it is not aware of any new information or data that materially affects the information included in this announcement and that all material assumptions and technical parameters underpinning this announcement continue to apply and have not materially changed.

Competent Person's Statement

The information in this announcement that relates to the Ore Reserves, Mineral Resources and Exploration Results has been reviewed and approved by Mr Moussa Diba who is a Member of the Australasian Institute of Mining and Metallurgy. Bassari Resources confirms that it is not aware of any new information or data that materially affects the information included in the relevant market announcement and, in the case of mineral resources that all material assumptions and technical parameters underpinning the estimates in the relevant market announcement continue to apply and have not materially changed. This information was prepared and first disclosed under the JORC Code 2004. It has not been updated since to comply with the JORC Code 2012 on the basis that the information has not materially changed since it was last reported. Mr Diba is the chief geologist of Bassari Resources Limited and has over 20 years' experience in the industry and has more than five years' experience which is relevant to the style of mineralisation being reported upon and the activity being undertaken to qualify as a Competent Person as defined in the 2012 Edition of the "Australasian Code for Reporting of Exploration Results, Mineral Resources and Ore Reserves". Mr Diba consents to the inclusion in the report of the matters based on the information in the form and context in which it appears.

For Further Information Contact: Executive Chairman

Mr Alex Mackenzie
Ph: +61 3 9629 9925


Company Secretary

Mr Ian Riley


Ph: +61 3 9629 9925

APPENDIX A

Douta Clinic



Medical Equipment



New accommodation under construction





APPENDIX C

Upgraded Mess Facility





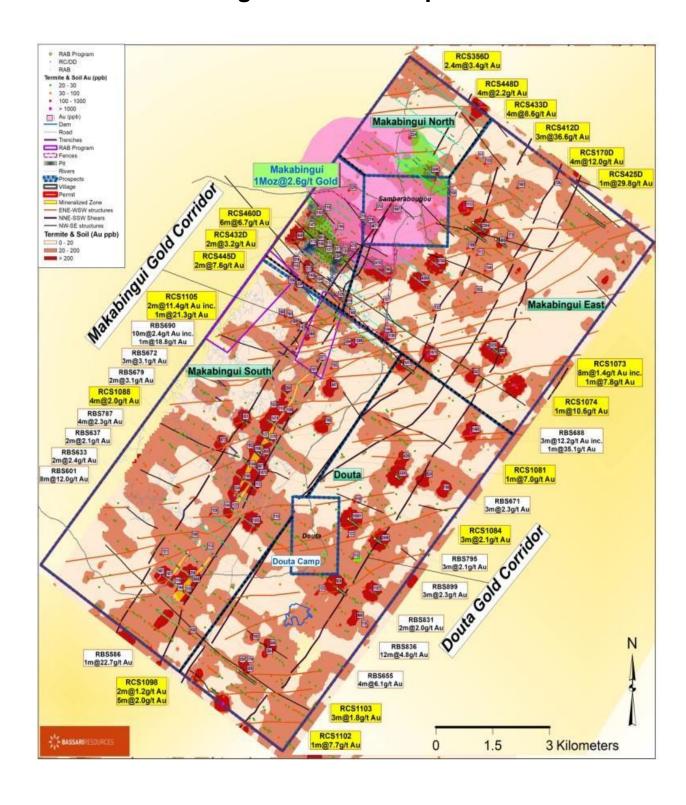
APPENDIX D

Procurement of 5 Toyota Pickups and a Bus





Anomalous gold zones (in red) throughout the entire permit



Senegal Project - JORC Table 1 Section 1 Sampling Techniques and Data

Criteria

JORC Code explanation

oone capia

Sampling techniques Nature and quality of sampling (eg cut channels, random chips, or specific specialised industry standard measurement tools appropriate to the minerals under investigation, such as down hole gamma sondes, or handheld XRF instruments, etc). These examples should not be taken as limiting the broad meaning of sampling.

Include reference to measures taken to ensure sample representivity and the appropriate calibration of any measurement tools or systems used.

Aspects of the determination of mineralisation that are Material to the Public Report.

In cases where 'industry standard' work has been done this would be relatively simple (eg 'reverse circulation drilling was used to obtain 1 m samples from which 3 kg was pulverised to produce a 30 g charge for fire assay'). In other cases, more explanation may be required, such as where there is coarse gold that has inherent sampling problems. Unusual commodities or mineralisation types (eg submarine nodules) may warrant disclosure of detailed information.

Commentary

Sub surface samples have been collected by a variety of different drilling techniques (see below). Samples either comprise chips or core.

Termite samples are approximately 2-3kg composite samples collected as discrete samples from regular intervals around the mounds at a height of 1.5m from the ground.

Trench samples are collected as continuous 1m channel samples along walls perpendicular to the structures with selective sample of quartz veins.

Where interpretations are confirmed, the drill holes and trenches are oriented perpendicular to the interpreted strike of the mineralised trend.

Rock samples comprise multiple chips considered to be representative of the horizon or outcrop being sampled.

Samples submitted for assay typically weigh 2-3kg.

RAB samples are collected as 1m samples from which grab samples are taken to produce a 5m composite weighing 2- 3kg.

RC samples are homogenised by riffle splitting prior to sampling, a composite of 3m or a 1m interval of 2-3kg submitted for assay.

Diamond core is split by a core saw with half the core submitted for assay and the other half stored in trays on site. Samples are typically submitted as 1m intervals although within the mineralised zones irregular lengths are collected to reflect rock type and alteration intensity.

Drilling techniques

Drill type (eg core, reverse circulation, open-hole hammer, rotary air blast, auger, Bangka, sonic, etc) and details (eg core diameter, triple or standard tube, depth of diamond tails, face-sampling bit or other type, whether core is oriented and if so, by what method, etc).

Drilling techniques used in Senegal comprise:

- Reverse Circulation (RC)/4.5-5.5", face sampling hammer
- Rotary Air Blast (RAB)/3.5-4.5" bit, open hole blade or hammer
- Diamond Core/HQ diameter in the oxidized zone and NQ in the fresh rock, standard tube with all core oriented when feasible.
 Diamond tails NQ are also drilled to extend RC holes.

Drill sample recovery

Method of recording and assessing core and chip sample recoveries and results assessed.

Measures taken to maximise sample recovery and ensure representative nature of the samples.

Whether a relationship exists between sample recovery and grade and whether sample bias may have occurred due to preferential loss/gain of fine/coarse material.

To provide an indication of recovery, the most appropriate means is to weigh each bag as it comes off the cyclone using scales. The expected volume of material is estimated by confirming the bit (or hole) diameter with the driller and multiplying the area of the hole by 100 cm (length of interval).

Each sample should have a similar weight unless there is a good geological reason. To date sample recoveries have averaged >95%.

Drill collars are sealed to prevent sample loss and percussion holes are normally drilled dry to prevent poor recoveries and contamination caused by water ingress. Wet intervals are noted in case of unusual results.

No sample recovery / grade relationship noted as yet.

Logging

Whether core and chip samples have been geologically and geotechnically logged to a level of detail to support appropriate Mineral Resource estimation, mining studies and metallurgical studies.

Whether logging is qualitative or quantitative in nature. Core (or costean, channel, etc) photography.

The total length and percentage of the relevant intersections loaged.

In conjunction with sampling, the geologist carries out geological logging of drill chips. A handful of metre sample is sieved in water to clean the drill chips to be logged geologically on paper log sheets. All drill holes are logged on 1 metre intervals and the following observations recorded:

Recovery, quality (i.e. degree of contamination), wet/dry, hardness, colour, grainsize, texture, mineralogy, lithology, structure type and intensity, vein type and %, sulphide type and %, alteration assemblage and magnetic susceptibility.

The depth of the water table is recorded. RQD and structural orientation data are collected for diamond core.

Logging is quantitative, based on visual field estimates. All drill core is oriented, photographed dry and wet prior to cutting.

All holes are logged from start to end.

Criteria	JORC Code explanation	Commentary
Sub-sampling	If core, whether cut or sawn and whether quarter, half	Core is sawn and half or quarter submitted for assay
techniques and sample preparation	core is taken. If non-core, whether riffled, tube sampled, rotary split, etc and whether sampled wet or dry.	Non-core samples are collected as 1 metre samples, riffle split and then composited by tube sampling the bags. Samples are typically dry.
	For all sample types, the nature, quality and appropriateness of the sample preparation technique.	Sample preparation follows industry best practice standards and is conducted by internationally recognized laboratories, including oven drying, jaw crushing and pulverizing so that 85% passes - 75
	Quality control procedures adopted for all sub-sampling stages to maximise representivity of samples.	microns. All sample batches include duplicates (1:40), blanks (1:80) and
	Measures taken to ensure that the sampling is representative of the in situ material collected, including for instance results for field duplicate/second-half sampling.	certified standards (1:80).
		Measures taken include: regular cleaning of cyclones, splitters and sampling equipment to prevent contamination;
	Whether sample sizes are appropriate to the grain size of the material being sampled.	 statistical comparison of duplicate samples; and statistical comparison of anomalous 5m composite assays versus average of follow up 1m assays.
		Comparison of anomalous duplicates shows excellent repeatability indicating sample size is appropriate to the grain size.
Quality of assay data and laboratory tests	The nature, quality and appropriateness of the assaying and laboratory procedures used and whether the technique is considered partial or total.	Assay and laboratory procedures have been selected following a review of techniques provided by internationally certified laboratories (SGS and ALS Laboratories).
	For geophysical tools, spectrometers, handheld XRF	The techniques used for gold are total.
	instruments, etc, the parameters used in determining the analysis including instrument make and model, reading times, calibrations factors applied and their derivation, etc.	After weighing, drying, fine crushing of entire sample to better than 70% passing 2mm, a split of 1.5 kg is pulverized to better than 85% passing 75 microns.
	Nature of quality control procedures adopted (eg standards, blanks, duplicates, external laboratory checks) and whether acceptable levels of accuracy (ie lack of bias) and precision have been established.	Gold grade is determined by Fire Assay with Flame-AAS finish. A 50g nominal sample weight with method precision of +/- 10% and reporting limit of 0.01 – 100 ppm.
		If visible gold is identified in the sample then Screen Fire Assaying is used. Up to 1kg is wet screened at 75 microns, the oversize is completely fused with sieve cloth in lead and the undersize is assayed with duplicate Fire Assay /AAS finish.
		Multiple certified standards with varying gold assay are selected randomly and submitted every 80 samples. Barren granitic material from a road quarry at Saraya is submitted every 80 samples. Duplicates are collected every 40 samples and assayed.
		Comparison of results indicates good levels of accuracy and precision.
Verification of	The verification of significant intersections by either	None undertaken.
sampling and assaying	independent or alternative company personnel.	No twinned holes.
	The use of twinned holes. Documentation of primary data, data entry procedures, data verification, data storage (physical and electronic) protocols. Discuss any adjustment to assay data.	All field data is manually collected, entered into excel spreadsheets, validated and loaded into an Acquire database. (NB data cannot be loaded into Acquire unless it is validated first)
		Hard copies are stored in the site office at Douta Camp and electronic data is stored on the Database server in Dakar Office. Data is exported from Acquire for processing by a number of different software packages.
		All electronic data is routinely backed up.
		No adjustment to assay data required.
Location of data points	Accuracy and quality of surveys used to locate drill holes (collar and down-hole surveys), trenches, mine workings	All drill holes, trenches, workings and geochemical samples are initially located using a hand held GPS.
	and other locations used in Mineral Resource estimation. Specification of the grid system used.	Drill holes that will be used in Mineral Resource estimation are accurately located using a Total Station or DGPS.
	Quality and adequacy of topographic control.	All RC and diamond holes have been surveyed by a down hole digital survey camera.

The grid system used is WGS 84 Zone 28N, however, for reporting purposes, and to maintain confidentiality, local coordinates are sometimes used.

Nominal RLs based on regional topographic datasets are used initially and updated if Total Station coordinates are collected.

Criteria	JORC Code explanation	Commentary
Data spacing and distribution	Data spacing for reporting of Exploration Results. Whether the data spacing and distribution is sufficient to establish the degree of geological and grade continuity	Varies up to 400m spacing for soil/termite geochemistry, trenching and RAB drilling and up to 50m for RC and diamond drilling.
	appropriate for the Mineral Resource and Ore Reserve estimation procedure(s) and classifications applied. Whether the data spacing and distribution is sufficient to	Data spacing is appropriate for Mineral Resource or Ore Reserve Estimations at Makabingui and Konkouto Hill and not yet for other areas.
	establish the degree of geological and grade continuity appropriate for the Mineral Resource and Ore Reserve estimation procedure(s) and classifications applied. Whether sample compositing has been applied.	Some RC/RAB drill samples are initially collected as 3 or 5 metre intervals which have been composited from 1 metre intervals. 1 metre samples are submitted at a later date if the results from 5 metre samples are considered significant based on grade and setting.
Orientation of data in relation to geological structure	Whether the orientation of sampling achieves unbiased sampling of possible structures and the extent to which this is known, considering the deposit type. If the relationship between the drilling orientation and the orientation of key mineralised structures is considered to have introduced a sampling bias, this should be assessed	Current program for Konkouto Hill is perpendicular to the interpreted strike of the mineralisation and sampling is unbiased to the extent practically possible. Previous drilling was not necessarily in the same orientation. At other prospects drilling and trenching are perpendicular to the interpreted strike of the mineralisation.
	and reported if material.	No orientation based sampling bias has been recognised, however, it is possible that earlier drilling at Konkouto Hill has drilled down and sub parallel to mineralised structures.
Sample security	The measures taken to ensure sample security.	Company geologists supervise all sampling and subsequent storage in field and deliver samples to ALS lab in Burkina Faso via Mali or to SGS Laboratory at Bamako and receive an official receipt of delivery.
Audits or reviews	The results of any audits or reviews of sampling techniques and data.	AMC Makabingui Resource Estimation Report February 2013:
		None completed for other areas.

Section 2 Reporting of Exploration Results

Section 2 Reporting of Exploration Results		
Criteria	JORC Code explanation	Commentary
Mineral tenement and land tenure status	Type, reference name/number, location and ownership including agreements or material issues with third parties such as joint ventures, partnerships, overriding royalties, native title interests, historical sites, wilderness or national park and environmental settings. The security of the tenure held at the time of reporting along with any known impediments to obtaining a licence to operate in the area.	The Senegal Project comprises one granted prospecting licence (Moura) and one mining licence (Makabingui Gold Project). The tenement package comprises a contiguous, 590 km² area located ~700km ESE of Dakar, Senegal. Bassari has a 70/30 joint venture on the exploration licence and 64/36 on the mining licence with local companies. Bassari has previously mined an alluvial source at Douta and operated a gravity recovery processing plant, and is preparing for the development of a hard rock project on Makabingui.
		On the grant of a mining tenement, royalties are payable to the Senegal government (5% NSR), which has a right to obtain up to 25% of the project by contributing a market purchase price.
		There are no other material issues affecting the tenements.
		All granted tenements are in good standing and there are no impediments to operating in the area.
Exploration done by other parties	Acknowledgment and appraisal of exploration by other parties.	The Senegal Project has been held by Bassari since 2004. There were no intense exploration activities completed on the tenements prior to Bassari's involvement.
		Some areas have been mined to shallow depths by artisanal miners.
Geology	Deposit type, geological setting and style of mineralisation.	The Senegal Project has gold mineralisation occurring in association with quartz veins in metagabbro, granite and adjacent sediments. All known economic mineralisation is structurally controlled by secondary and tertiary splays along major regional mineralised structures.
		Gold is structurally controlled but hosted in a number of different settings and lithologies similar to Archaean lode style gold systems mined in Western Australia and Canada.

Criteria	JORC Code explanation	Commentary
Drill hole Information	A summary of all information material to the understanding of the exploration results including a tabulation of the following information for all Material drill holes: • easting and northing of the drill hole collar • elevation or RL (Reduced Level – elevation above sea level in metres) of the drill hole collar • dip and azimuth of the hole • down hole length and interception depth • hole length.	See body of report.
Data aggregation methods	In reporting Exploration Results, weighting averaging techniques, maximum and/or minimum grade truncations (eg cutting of high grades) and cut-off grades are usually Material and should be stated. Where aggregate intercepts incorporate short lengths of high grade results and longer lengths of low grade results, the procedure used for such aggregation should be stated and some typical examples of such aggregations should be shown in detail. The assumptions used for any reporting of metal equivalent values should be clearly stated.	Intercepts are calculated using lower cuts of 0.2 and 0.5g/t gold. No top cuts used to date. Internal waste (i.e. <cut (see="" a="" appendices).="" are="" attached="" between="" cut="" equivalents="" exceed="" grade="" grades.="" have="" high="" highlighted="" impact="" intersection="" intervals="" is="" limited="" material="" metal="" mineralised="" no="" of="" off="" off)="" on="" overall="" reported.<="" samples="" separately="" short="" td="" that="" to="" two=""></cut>
•	These relationships are particularly important in the reporting of Exploration Results. If the geometry of the mineralisation with respect to the drill hole angle is known, its nature should be reported. If it is not known and only the down hole lengths are reported, there should be a clear statement to this effect (eg 'down hole length, true width not known').	True widths of the mineralisation depend on the angle of the drill hole and the dip of the mineralisation.
Diagrams	Appropriate maps and sections (with scales) and tabulations of intercepts should be included for any significant discovery being reported These should include, but not be limited to a plan view of drill hole collar locations and appropriate sectional views.	See Figures in body of this release
Balanced reporting	Where comprehensive reporting of all Exploration Results is not practicable, representative reporting of both low and high grades and/or widths should be practiced to avoid misleading reporting of Exploration Results.	Comprehensive reporting has been undertaken with both mineralised and unmineralised holes/trenches listed in previously reported ASX releases and for the current program in the body of this release.
exploration data	Other exploration data, if meaningful and material, should be reported including (but not limited to): geological observations; geophysical survey results; geochemical survey results; bulk samples – size and method of treatment; metallurgical test results; bulk density, groundwater, geotechnical and rock characteristics; potential deleterious or contaminating substances.	All meaningful and material data reported
	The nature and scale of planned further work (eg tests for lateral extensions or depth extensions or large- scale stepout drilling).	Pending future funding