



CORPORATE INFORMATION

Bassari Resources Limited is an Australian ASXlisted company focused on discovering and developing multimillion ounce gold deposits in the Birimian Gold Belt, Senegal, West Africa.

FAST FACTS

ASX Code **BSR**

1,821,805,586 Issued Capital

No of shareholders 2,358 Top 20

INVESTMENT HIGHLIGHTS

Mineral tenements over approximately 790km² of prospective Birimian Gold Belt, Senegal.

- Makabingui Gold Project Feasibility Study -Initial high grade open pit project of 1Mt at 5.7g/t for 171,000 oz production inventory, \$680/oz cash cost, US\$88m after tax cash flow in first three years, and expansion anticipated from underground and infill drilling of 8km Makabingui South zone.
- Makabingui Gold Project Mineral Resource (Prepared and disclosed under JORC Code 2004 and remains unchanged) 1 Moz in 11.9 Mt at 2.6 g/t gold (0.5 g/t cut-off) :
 - Indicated: 336,000 oz in 2.6 Mt at 4.0g/t
 - Inferred: 669,000 oz in 9.3 Mt at 2.2g/t
- Makabingui Gold Project open pit JORC 2012 Probable Ore Reserve:
 - 158,000 oz in 0.86 Mt at 5.7 g/t
- Senegal, stable democracy since 1960.
- Well located tenements in a +60M ounce gold province hosting world class deposits.
- Multiple prospects identified along 80km of partially drilled mineralised strike.

BOARD AND MANAGEMENT

Alex Mackenzie

Executive Chairman

Philip Bruce

Non-Executive Director

Peter Spivey

Director

Company Secretary/Chief Financial Officer

CONTACT US

Bassari Resources Limited (ACN 123939042)

Level 17, 500 Collins Street.

Melbourne, Victoria, 3000, Australia.

T: +61 3 9614 0600 F: +61 3 9614 0550

Email: admin@bassari.com.au Website: www.BassariResources.com

25 January 2017

ASX ANNOUNCEMENT

KONKOUTOU HILL RESOURCE DRILLING RESULTS

The Directors are pleased to report that the final assay results have been received for the initial resource drilling program at the Konkoutou Hill deposit within the Moura Permit.

HIGHLIGHTS

- The last reverse circulation and diamond drilling results from the November 2016 initial resource drilling program have returned further high grade and encouraging gold intercepts.
- These additional drilling results have also confirmed the continuity of gold mineralised structures at the Konkoutou Hill gold deposit over a strike length of about 450 metres.
- Geological interpretation and assay results for the Konkoutou Hill deposit are being compiled for 3D modelling and resource estimation by international consultants.

DRILLING REPORT

The more significant gold intercepts from the last few holes include :

- 11m at 5.7g/t Au from 21m including 1m at 44.2g/t Au and 5m at 1.4g/t Au (RCM084)
- 5m at 4.9g/t Au from 23m including 1m at 22.2 g/t Au and 4m at 2.0g/t Au (RCM087)
- 3m at 2.9g/t Au from 50m (RCM089)
- 2m at 2.5g/t Au from 64m and 2m at 1.9g/t Au from 74m (RCM083)

The initial resource drilling program followed up the earlier high grade drilling results and has provided sufficient drill coverage to estimate a resource for the deposit, particularaly to the depth of weathering at about 50m below surface. Further drilling is planned at a later stage to extend the deposit and for pre-development requirements.

These drilling results have confirmed the continuity of the gold mineralised structures at Konkoutou Hill over a strike length of about 450m together with strong intersections previously reported (8 April, 22 June and 28 November 2016 Releases), including:

- 21m at 3.5g/t Au from 54m including 6m at 9.6 g/t Au (RCM077)
- 10m at 5.1g/t Au from 96m including 4m at 9.3g/t Au (RCM075)
- 15m at 1.1g/t Au from 46m (RCM078)
- 4m at 3.6g/t Au from 89m (RCM066)
- 4m at 3.5g/t Au from 76m (RCM069D)
- 3m at 4.2g/t Au from 24m (RCM076)
- 2m at 8.3g/t Au from 83m (RCM079D)
- 27m at 1.7g/t Au including 2m at 10.5 g/t (RCM060)
- 22m at 1.5g/t Au including 9m at 3.0 g/t (RCM055)
- 9m at 2.2g/t Au (RCM061)

Earlier results previously reported (January and May 2012 included:

- 9m at 11.5g/t Au including 3m at 33.9g/t (DDM003)
- 50m at 2.5g/t Au (RCM002)
- 20m at 3.0g/t Au (RCM012)
- 5m at 4.7g/t (RCM025)

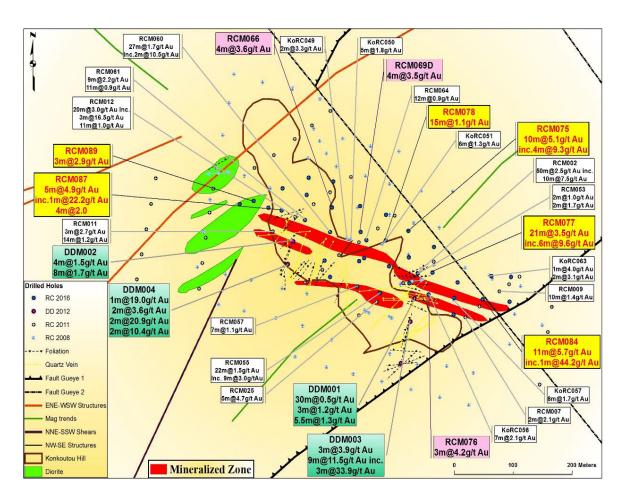


Figure 1 - Konkoutou Hill deposit with main Au intercepts including new results (in yellow colour)

Initial Resource Drilling Program at Konkoutou Hill

The drilling program totalled **2922m** including **2424m of reverse circulation (RC) and 498m** of diamond drilling (DD) in a grid of 40m x 40m. The objective of the drilling was to confirm the continuity of the mineralised structures previously intersected, at depth and along strike and to provide data to estimate a resource.

There were 24 RC holes (RCM066 to RCM089) in eleven lines along the deposit. Most of the holes were drilled towards the south at a dip of -60° in order to intersect perpendicularly the maximum number of structures controlling the gold mineralisation. The RC program drilled the deposit to below the depth of weathering, which is at about 50m below surface.

Seven RC holes were extended by diamond drilling (RCM056D, RCM067D, RCM069D; RCM070D, RCM071D, RCM079D and RCM082D) in order to check for deeper mineralised structures below the depth of weathering. Many narrow veins have been intersected in the DD program and interpretation of the deeper mineralised structures will provide further drilling targets at depth.

The lithology logged in the diamond core is mainly foliated greywacke and shale intersected by quartz veins and quartz veinlets. Locally quartz feldspar porphyry fingers (1-2m width) have intruded the sedimentary units.

The drilling information and geological interpretation of the gold mineralised structures is being compiled for a resource estimation by international consultants and the preparation of a feasibility study for the development of the deposit. While it is expected that the Konkoutou Hill project will be a satellite source for the Makabingui processing plant, which is located 35 kilometres to the south, the Konkoutou area is well-mineralised and may be the focus of later production for the Company.

The results of the drilling are shown in Figure 1 and Appendices 1a and 1b.

Konkoutou Group Prospects

The Konkoutou group of prospects together have the largest and strongest geochemical gold-in-soil anomaly on the Bassari leases covering an area of 5km x 5km. The Konkoutou Hill deposit is the most advanced of the eight identified prospects in the Moura Permit and is outlined by strong, wide soil anomalies of 2km x 0.5km (Figure 2).

The resource drilling has confirmed that Konkoutou Hill Gold Deposit is related to:

- A shear zone oriented NE-SW which is regionally controlling gold mineralisation (Figure 3)
- A NW-trending, slightly NE-dipping gold structure extending over 450 metres, which is folded with a variation of the dip from shallow to subvertical
- Gold is associated with quartz carbonate and quartz feldspar porphyry veins with pyrite and arsenopyrite in a fractured and sheared sedimentary sequence constituted mainly by greywacke and shale

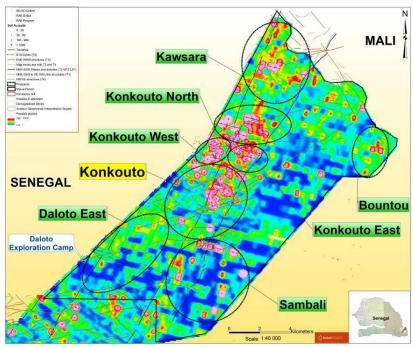


Figure 2- Moura Permit defined prospects

Structurally, Konkoutou Hill is related to NW-SE thrust zones which are in a NE-SW trending mineralised shear zone. The area includes many mineralised quartz veins. Gold bearing quartz veins occur as fracture filling in a sheared greywacke unit trending NW and dipping to the NE. The mineralised quartz veins have a general NNE-SSW to E-W direction. Quartz veins are sometimes parallel to cleavage and thrust planes and deformed into extensional shear bands (Figure 3).

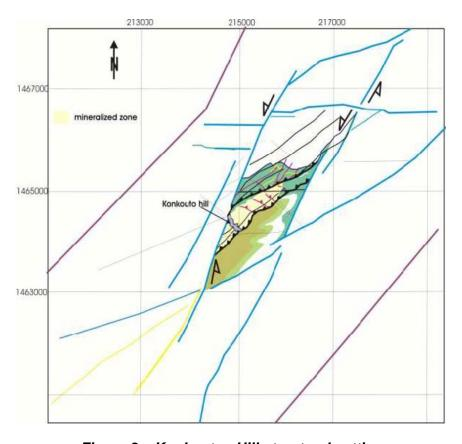


Figure 3 – Konkoutou Hill structural setting

About Bassari

Melbourne - based West African gold developer Bassari Resources Limited (ASX:BSR) has a strategic portfolio of exploration permits focused on the Birimian Gold Belt in Senegal. The permits cover an area of 790 km² with 80km of strike along the combined three contiguous permits. The permits are located within the Kenieba Inlier which is a +60M ounce gold region. Bassari's vision is to discover and delineate gold resources which can be developed into profitable operations.

Forward-Looking Statement

This release may include forward-looking statements which are based on assumptions and judgements of management regarding future events and results. Statements regarding Bassari Resources Limited plans with respect to future exploration and drilling are forward-looking statements. Forward-looking statements are necessarily subject to risks, uncertainties and other factors, many of which are outside the control of Bassari Resources Limited that could cause actual results to differ materially from such statements. Bassari Resources Limited makes no undertaking to subsequently update or revise the forward-looking statements made in this release to reflect events or circumstances after the date of this release.

Competent Person's Statement

The information in this announcement that relates to the Mineral Resources and Exploration Results has been reviewed and approved by Mr Moussa Diba who is a Member of the Australasian Institute of Mining and Metallurgy. Mr Diba is the chief geologist of Bassari Resources Limited and has over 20 years' experience in the industry and has more than five years' experience which is relevant to the style of mineralisation being reported upon and the activity being undertaken to qualify as a Competent Person as defined in the 2012 Edition of the "Australasian Code for Reporting of Exploration Results, Mineral Resources and Ore Reserves". Mr Diba consents to the inclusion in the report of the matters based on the information in the form and context in which it appears.

The Mineral Resource information referred to in the announcement was prepared and first disclosed under the JORC Code 2004. It has not been updated since to comply with the JORC Code 2012 on the basis that the information has not changed since it was last reported.

For Further Information Contact: Executive Chairman

Mr Alex Mackenzie

Ph: +61 3 9614 0600

Company Secretary

Mr Ian Riley

Ph: +61 3 9614 0600

Appendix 1a: Konkoutou Hill DD Drilling Results Received

Hole_ID	From(m)	To(m)	Interval(m)	Au_g/t	Au Intercepts_cut-off grade 0.5g/t Au
RCM067D	93	94	1	0.39	
	94	95	1	0.34	
	95	96	1	2.61	1m@2.6g/t Au from 95m
	96	97	1	0.18	
RCM070D	96	97	1	0.59	
	97	98	1	3.81	4 014 / 4 0
	98	99	1	0.47	4m@1.4g/t Au from 96m
	99	100	1	0.56	
RCM071	122	123	1	0.99	1m@1.0g/t Au from 122m
	123	124	1	0.39	
RCM079	98	99	1	0.34	
	99	100	1	0.51	
	100	101	1	0.87	<u>3m@0.6g/t</u> Au from 99m
	101	102	1	0.46	
	102	103	1	0.27	
	107	108	1	0.48	<u>1m@0.5g/t</u> Au from 107m

Appendix 1b: Konkoutou Hill RC Drilling Additional Results Received

Hole_ID	From(m)	To(m)	Interval(m)	Au_g/t	Au Intercepts_cut-off grade 0.5g/t Au
RCM083	55	56	1	1.58	1m@1.6g/t Au from 55m
	64	65	1	0.71	
	65	66	1	4.33	2m@2.5g/t Au from 64m
	74	75	1	2.78	
	75	76	1	0.99	2m@1.9g/t Au from 74m
RCM084	6	7	1	1.14	1m@1.1g/t Au from 6m
	17	18	1	0.87	1m@0.9g/t Au from 17m
	21	22	1	0.87	
	22	23	1	0.66	
	23	24	1	1.87	
	24	25	1	8.64	
	25	26	1	0.62	
	26	27	1	0.90	11m@5.7g/t Au from 21m
	27	28	1	0.15	
	28	29	1	1.03	
	29	30	1	2.21	
	30	31	1	1.35	
	31	32	1	44.25	
	36	37	1	4.79	
	37	38	1	0.12	
	38	39	1	0.02	5m@1.4g/t Au from 36m
	39	40	1	0.54	
	40	41	1	1.71	
RCM085	46	47	1	0.53	1m@0.5g/t Au from 46m
RCM086	8	9	1	0.63	220.6.4.4.5
	9	10	1	0.58	2m@0.6g/t Au from 8m
RCM087	2	3	1	3.69	1m@3.7g/t Au from 2m
	18	19	1	1.19	1m@1.2g/t Au from 18m
	23	24	1	22.20	
	24	25	1	0.56	
	25	26	1	0.23	5m@4.9g/t Au from 23m
	26	27	1	0.21]
	27	28	1	1.14	
	37	38	1	3.01	
	38	39	1	0.21	Am @ 2 O = 14 A = France 2.7
	39	40	1	3.22	4m@2.0g/t Au from 37m
	40	41	1	1.39	

Hole_ID	From(m)	To(m)	Interval(m)	Au_g/t	Au Intercepts_cut-off grade 0.5g/t Au
RCM088	78	79	1	1.11	
	79	80	1	0.39	3m@0.7g/t Au from 78m
	80	81	1	0.48	
	87	88	1	1.96	1m@2g/t Au from 87m
RCM089	1	2	1	0.96	1m@1g/t Au from 1m
	17	18	1	0.68	1@0.7g/t Au from 17m
	50	51	1	1.11	
	51	52	1	4.85	3m@2.9g/t Au from 50m
	52	53	1	2.64	

Senegal Project - JORC Table 1 Section 1 Sampling Techniques and Data

Criteria

JORC Code explanation

Sampling techniques Nature and quality of sampling (eg cut channels, random chips, or specific specialised industry standard measurement tools appropriate to the minerals under investigation, such as down hole gamma sondes, or handheld XRF instruments, etc). These examples should not be taken as limiting the broad meaning of sampling.

> Include reference to measures taken to ensure sample representivity and the appropriate calibration of any measurement tools or systems used.

Aspects of the determination of mineralisation that are Material to the Public Report.

In cases where 'industry standard' work has been done this would be relatively simple (eg 'reverse circulation drilling was used to obtain 1 m samples from which 3 kg was pulverised to produce a 30 g charge for fire assay'). In other cases, more explanation may be required, such as where there is coarse gold that has inherent sampling problems. Unusual commodities or mineralisation types (eg submarine nodules) may warrant disclosure of detailed information.

Commentary

Sub surface samples have been collected by a variety of different drilling techniques (see below). Samples either comprise chips or

Termite samples are approximately 2-3kg composite samples collected as discrete samples from regular intervals around the mounds at a height of 1.5m from the ground.

Trench samples are collected as continuous 1m channel samples along walls perpendicular to the structures with selective sample of quartz veins.

Where interpretations are confirmed, the drill holes and trenches are oriented perpendicular to the interpreted strike of the mineralised trend.

Rock samples comprise multiple chips considered to be representative of the horizon or outcrop being sampled.

Samples submitted for assay typically weigh 2-3kg.

RAB samples are collected as 1m samples from which grab samples are taken to produce a 5m composite weighing 2-3kg.

RC samples are homogenised by riffle splitting prior to sampling and then assayed as 1m intervals with 2-3kg submitted for assay.

Diamond core is split by a core saw with half the core submitted for assay and the other half stored in trays on site. Samples are typically submitted as 1m intervals although within the mineralised zones irregular lengths are collected to reflect rock type and alteration intensity.

Drilling techniques

Drill type (eg core, reverse circulation, open-hole hammer, rotary air blast, auger, Bangka, sonic, etc) and details (eg core diameter, triple or standard tube, depth of diamond tails, face-sampling bit or other type, whether core is oriented and if so, by what method, etc).

Drilling techniques used in Senegal comprise:

- Reverse Circulation (RC)/4.5-5.5", face sampling hammer
- Rotary Air Blast (RAB)/3.5-4.5" bit, open hole blade or hammer
- Diamond Core/HQ diameter in the oxidized zone and NQ in the fresh rock, standard tube with all core oriented when feasible. Diamond tails NQ are also drilled to extend RC holes.

Drill sample recovery

Method of recording and assessing core and chip sample recoveries and results assessed.

Measures taken to maximise sample recovery and ensure representative nature of the samples.

Whether a relationship exists between sample recovery and grade and whether sample bias may have occurred due to preferential loss/gain of fine/coarse material.

To provide an indication of recovery, the most appropriate means is to weigh each bag as it comes off the cyclone using scales. The expected volume of material is estimated by confirming the bit (or hole) diameter with the driller and multiplying the area of the hole by 100 cm (length of interval).

Each sample should have a similar weight unless there is a good geological reason. To date sample recoveries have averaged >95%.

Drill collars are sealed to prevent sample loss and percussion holes are normally drilled dry to prevent poor recoveries and contamination caused by water ingress. Wet intervals are noted in case of unusual results.

No sample recovery / grade relationship noted as yet.

Logging

Whether core and chip samples have been geologically and geotechnically logged to a level of detail to support appropriate Mineral Resource estimation, mining studies and metallurgical studies.

Whether logging is qualitative or quantitative in nature. Core (or costean, channel, etc) photography.

The total length and percentage of the relevant intersections logged.

In conjunction with sampling, the geologist carries out geological logging of drill chips. A handful of metre sample is sieved in water to clean the drill chips to be logged geologically on paper log sheets. All drill holes are logged on 1 metre intervals and the following observations recorded:

Recovery, quality (i.e. degree of contamination), wet/dry, hardness, colour, grainsize, texture, mineralogy, lithology, structure type and intensity, vein type and %, sulphide type and %, alteration assemblage and magnetic susceptibility.

The depth of the water table is recorded. RQD and structural orientation data are collected for diamond core.

Logging is quantitative, based on visual field estimates. All drill core is oriented, photographed dry and wet prior to cutting.

All holes are logged from start to end.

Criteria	JORC Code explanation	Commentary
Sub-sampling techniques and	If core, whether cut or sawn and whether quarter, half core is taken.	Core is sawn and half or quarter submitted for assay
sample preparation	If non-core, whether riffled, tube sampled, rotary split, etc and whether sampled wet or dry.	Non-core samples are collected as 1 metre samples, riffle split and then composited by tube sampling the bags. Samples are typically dry.
	For all sample types, the nature, quality and appropriateness of the sample preparation technique.	Sample preparation follows industry best practice standards and is conducted by internationally recognized laboratories, including oven drying, jaw crushing and pulverizing so that 85% passes - 75
	Quality control procedures adopted for all sub-sampling stages to maximise representivity of samples.	microns.
	Measures taken to ensure that the sampling is	All sample batches include duplicates (1:40), blanks (1:80) and certified standards (1:80).
	representative of the in situ material collected, including for instance results for field duplicate/second-half sampling.	Measures taken include: regular cleaning of cyclones, splitters and sampling equipment to prevent contamination;
	Whether sample sizes are appropriate to the grain size of the material being sampled.	 statistical comparison of duplicate samples; and statistical comparison of anomalous 5m composite assays versus average of follow up 1m assays.
		Comparison of anomalous duplicates shows excellent repeatability indicating sample size is appropriate to the grain size.
Quality of assay data and laboratory tests	The nature, quality and appropriateness of the assaying and laboratory procedures used and whether the technique is considered partial or total.	Assay and laboratory procedures have been selected following a review of techniques provided by internationally certified laboratories (SGS and ALS Laboratories).
	For geophysical tools, spectrometers, handheld XRF	The techniques used for gold are total.
	instruments, etc, the parameters used in determining the analysis including instrument make and model, reading times, calibrations factors applied and their derivation, etc.	After weighing, drying, fine crushing of entire sample to better than 70% passing 2mm, a split of 1.5 kg is pulverized to better than 85% passing 75 microns.
	Nature of quality control procedures adopted (eg standards, blanks, duplicates, external laboratory checks) and whether acceptable levels of accuracy (ie lack of bias)	Gold grade is determined by Fire Assay with Flame-AAS finish. A 50g nominal sample weight with method precision of +/- 10% and reporting limit of $0.01-100~\rm ppm$.
	and precision have been established.	If visible gold is identified in the sample then Screen Fire Assaying is used. Up to 1kg is wet screened at 75 microns, the oversize is completely fused with sieve cloth in lead and the undersize is assayed with duplicate Fire Assay /AAS finish.
		Multiple certified standards with varying gold assay are selected randomly and submitted every 80 samples. Barren granitic material from a road quarry at Saraya is submitted every 80 samples. Duplicates are collected every 40 samples and assayed.
		Comparison of results indicates good levels of accuracy and precision.
Verification of	The verification of significant intersections by either	None undertaken.
sampling and assaying	independent or alternative company personnel.	No twinned holes.
	The use of twinned holes. Documentation of primary data, data entry procedures, data verification, data storage (physical and electronic)	All field data is manually collected, entered into excel spreadsheets, validated and loaded into an Acquire database. (NB data cannot be loaded into Acquire unless it is validated first)
	protocols. Discuss any adjustment to assay data.	Hard copies are stored in the site office at Douta Camp and electronic data is stored on the Database server in Dakar Office. Data is exported from Acquire for processing by a number of different software packages.
		All electronic data is routinely backed up.
		No adjustment to assay data required.
Location of data points	Accuracy and quality of surveys used to locate drill holes (collar and down-hole surveys), trenches, mine workings	All drill holes, trenches, workings and geochemical samples are initially located using a hand held GPS.
	and other locations used in Mineral Resource estimation. Specification of the grid system used.	Drill holes that will be used in Mineral Resource estimation are accurately located using a Total Station or DGPS.
	Quality and adequacy of topographic control.	All RC and diamond holes have been surveyed by a down hole digital survey camera.

The grid system used is WGS 84 Zone 28N, however, for reporting purposes, and to maintain confidentiality, local coordinates are sometimes used.

Nominal RLs based on regional topographic datasets are used initially and updated if Total Station coordinates are collected.

Criteria	JORC Code explanation	Commentary	
Data spacing and distribution	Data spacing for reporting of Exploration Results. Whether the data spacing and distribution is sufficient to	Varies up to 400m spacing for soil/termite geochemistry, trenching and RAB drilling and up to 50m for RC and diamond	
	establish the degree of geological and grade continuity	drilling.	
	appropriate for the Mineral Resource and Ore Reserve estimation procedure(s) and classifications applied.	Data spacing is appropriate for Mineral Resource or Ore Reserve Estimations at Makabingui and Konkoutou Hill and not yet for other areas.	
	Whether the data spacing and distribution is sufficient to		
	establish the degree of geological and grade continuity appropriate for the Mineral Resource and Ore Reserve estimation procedure(s) and classifications applied.	Some RAB drill samples are initially collected as 5 metre intervals which have been composited from 1 metre intervals. 1 metre samples are submitted at a later date if the results from 5 metre	
	Whether sample compositing has been applied.	samples are considered significant based on grade and setting.	
Orientation of data in relation to geological structure	Whether the orientation of sampling achieves unbiased sampling of possible structures and the extent to which this is known, considering the deposit type.	Current program for Kontoutou Hill is perpendicular to the interpreted strike of the mineralisation and sampling is unbiased to the extent practically possible. Previous drilling was not necessarily in the same orientation. At other prospects drilling and trenching are perpendicular to the interpreted strike of the mineralisation.	
	If the relationship between the drilling orientation and the orientation of key mineralised structures is considered to have introduced a sampling bias, this should be assessed		
	and reported if material.	No orientation based sampling bias has been recognised, however, it is possible that earlier drilling at Konkoutou Hill has drilled down and sub parallel to mineralised structures.	
Sample security	The measures taken to ensure sample security.	Company geologists supervise all sampling and subsequent storage in field and deliver samples to ALS lab in Burkina Faso via Mali or to SGS Laboratory at Bamako and receive an official receipt of delivery.	
Audits or reviews	The results of any audits or reviews of sampling techniques and data.	AMC Makabingui Resource Estimation Report February 2013: RC samples show low bias compared to diamond drill samples above 11g/t Au Standard assay results indicate some quality issues with	
		laboratory procedure (SGS Kayes and ALS Bamako, Ma though 2012 infill drilling confirmed earlier results.	
		None completed for other areas.	

Section 2 Reporting of Exploration Results

Criteria	JORC Code explanation	Commentary
Mineral tenement and land tenure status	Type, reference name/number, location and ownership including agreements or material issues with third parties such as joint ventures, partnerships, overriding royalties, native title interests, historical sites, wilderness or national park and environmental settings. The security of the tenure held at the time of reporting along with any known impediments to obtaining a licence to operate in the area.	The Senegal Project comprises 3 granted prospecting licences (Sambarabougou, Moura and Bounsankoba) and 1 mining application (Makabingui Gold Project) that is being processed through the final stages of granting. The tenement package comprises a contiguous, 800 km² area located ~700km ESE of Dakar, Senegal. Bassari have 70/30 joint ventures on the three exploration licences with local companies holding the licences. Bassari has previously mined an alluvial source at Douta and operated a gravity recovery processing plant.
		On the grant of a mining tenement, royalties are payable to the Senegal government (5% NSR), which has a right to obtain up to 25% of the project by contributing a market purchase price.
		There are no other material issues affecting the tenements.
		All granted tenements are in good standing and there are no impediments to operating in the area.
Exploration done by other parties	Acknowledgment and appraisal of exploration by other parties.	The Senegal Project has been held by Bassari since 2004. There were no intense exploration activities completed on the tenements prior to Bassari's involvement.
		Some areas have been mined to shallow depths by artisanal miners.
Geology	Deposit type, geological setting and style of mineralisation.	The Senegal Project has gold mineralisation occurring in association with quartz veins in metagabbro, granite and adjacent sediments. All known economic mineralisation is structurally controlled by secondary and tertiary splays along major regional mineralised structures.
		Gold is structurally controlled but hosted in a number of different settings and lithologies similar to Archaean lode style gold system mined in Western Australia and Canada.

Criteria	JORC Code explanation	Commentary
Drill hole Information	A summary of all information material to the understanding of the exploration results including a tabulation of the following information for all Material drill holes: • easting and northing of the drill hole collar • elevation or RL (Reduced Level – elevation above sea level in metres) of the drill hole collar • dip and azimuth of the hole • down hole length and interception depth • hole length.	See body of report.
Data aggregation methods	In reporting Exploration Results, weighting averaging techniques, maximum and/or minimum grade truncations (eg cutting of high grades) and cut-off grades are usually Material and should be stated. Where aggregate intercepts incorporate short lengths of high grade results and longer lengths of low grade results, the procedure used for such aggregation should be stated and some typical examples of such aggregations should be shown in detail. The assumptions used for any reporting of metal equivalent values should be clearly stated.	Intercepts are calculated using lower cuts of 0.2 and 0.5g/t gold. No top cuts used to date. Internal waste (i.e. <cut (see="" a="" appendices).="" are="" attached="" between="" cut="" equivalents="" exceed="" grade="" grades.="" have="" high="" highlighted="" impact="" intersection="" intervals="" is="" limited="" material="" metal="" mineralised="" no="" of="" off="" off)="" on="" overall="" reported.<="" samples="" separately="" short="" td="" that="" to="" two=""></cut>
•	These relationships are particularly important in the reporting of Exploration Results. If the geometry of the mineralisation with respect to the drill hole angle is known, its nature should be reported. If it is not known and only the down hole lengths are reported, there should be a clear statement to this effect (eg 'down hole length, true width not known').	True widths of the mineralisation depend on the angle of the drill hole and the dip of the mineralisation.
Diagrams	Appropriate maps and sections (with scales) and tabulations of intercepts should be included for any significant discovery being reported These should include, but not be limited to a plan view of drill hole collar locations and appropriate sectional views.	See Figures in body of this release
Balanced reporting	Where comprehensive reporting of all Exploration Results is not practicable, representative reporting of both low and high grades and/or widths should be practiced to avoid misleading reporting of Exploration Results.	Comprehensive reporting has been undertaken with both mineralised and unmineralised holes/trenches listed in previously reported ASX releases and for the current program in the body of this release.
exploration data	Other exploration data, if meaningful and material, should be reported including (but not limited to): geological observations; geophysical survey results; geochemical survey results; bulk samples – size and method of treatment; metallurgical test results; bulk density, groundwater, geotechnical and rock characteristics; potential deleterious or contaminating substances.	All meaningful and material data reported
	The nature and scale of planned further work (eg tests for lateral extensions or depth extensions or large- scale stepout drilling).	Pending future funding