



Maximising Gold Resources in Senegal

Africa Downunder Conference - Booth 125

29 – 31 August 2012

Disclaimer & Competent Persons Statement

This presentation has been prepared by Bassari Resources Limited ("Company"). It should not be considered as an offer or invitation to subscribe for or purchase any securities in the Company or as an inducement to make an offer or invitation in respect to those securities. No agreement to subscribe for the securities in the Company will be entered into on the basis of the presentation. Bassari Resources Limited makes no representation or warranty (express or implied) as to the accuracy, reliability or completeness of the information.

Bassari Resources Limited and its respective directors, employees, agents and consultants shall have no liability (including liability to any person by reason of negligence or negligent misstatement) for any statements, opinions, information or matters (express or implied) arising out of, contained in or derived from, or any omissions from the Presentation, except liability under statute that cannot be excluded. The presentation contains reference to certain intentions, expectations and plans for Bassari Resources Limited. These intentions, expectations and plans may or may not be achieved. They are based on certain assumptions which may not be met or on which views may differ. The performance and operations of Bassari Resources Limited may be influenced by a number of factors, many of which are outside the control of the Company.

No representation or warranty, express or implied, is made by Bassari Resources Limited or any of its representative directors, officers, employees, advisors, or agents that any intentions, expectations or plans will be achieved either totally or partially or that any particular rate of return will be achieved. Actual results and developments will almost certainly differ materially from those express or purport to be inclusive or to contain all information which its recipients may require in order to make an informed assessment of the Company's prospects. You should conduct your own investigation and perform your own analysis in order to satisfy yourself as to the accuracy and completeness of the information, statements, and opinions contained in this presentation before making any investment decision.

The information in this presentation that relates to Exploration Results and Mineral Resources has been reviewed and approved by Mr Chris Young who is a Member of the Australasian Institute of Mining and Metallurgy and the Australian Institute of Geoscientists. Mr Young has over 40 years experience in the industry and has more than 5 years experience which is relevant to the style of mineralisation being reported upon to qualify as a Competent Person as defined in the 2004 Edition of the "Australasian Code of Reporting of Exploration Results, Mineral Resources and Ore Reserves". Mr Young consents to the inclusion in the presentation of the matters based on the information in the form and context to which it appears.



Investment Highlights

- Highly prospective ground in West Africa's Birimian Belt
 - Geology Kenieba Inlier endowed with +50M ounces of gold
 - Country Senegal, politically stable and pro mining
 - Permits Significant exploration package across 850km² with 80km strike
 - Proximity Close to large scale operating gold mine Sabodala (~4Mtpa)
- Flagship Makabingui Gold Project Resource growth potential confirmed
- New discovery Konkouto Gold Prospect
- Regional exploration program advancing our prospect pipeline



Strategic Focus

Maximising Gold Resources

Flagship Makabingui Gold Project

- Resource drilling program confirms significant growth potential
- Targeting +1M oz by end of 2012
- Building on 503,000 oz in 6.1 Mt @ 2.6 g/t gold (0.5g/t cut-off) Indicated and Inferred

Konkouto Gold Prospect

- Gold discovery 35km from Makabingui
- Limited RC & DD drilling program completed
- Independent geological review underway



Corporate Details

| Capitai | Structure | |
|---------|-----------|--|
| | | |

Ordinary shares on issue: 572.6m

Listed options:

Capital Structura

• \$0.11 expire 30 November 2012 59.3m

Director & Management options: 5.8m

Market Capitalisation at \$0.045: \$25.8m

Cash: \$7.8m¹

Debt: -

Enterprise Value: \$18.0m

Note 1: As at 30 June 2012

Experienced Board & Senior Management Board

John Ballard - Non-Executive Chairman

+35 years experience – Investment banking, corporate and project development

Jozsef Patarica – Managing Director

+20 years experience – Management, project evaluation and exploration

Chris Young - Non-Executive Director

+40 years experience – Geologist, exploration and business development

Senior Management

Ian Riley - CFO & Company Secretary

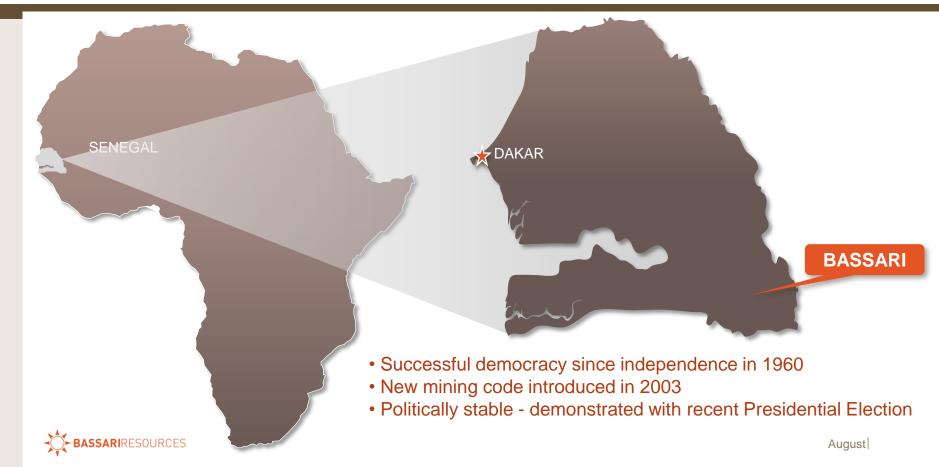
Chartered Accountant with +35 years experience

Moussa Diba – Exploration Manager

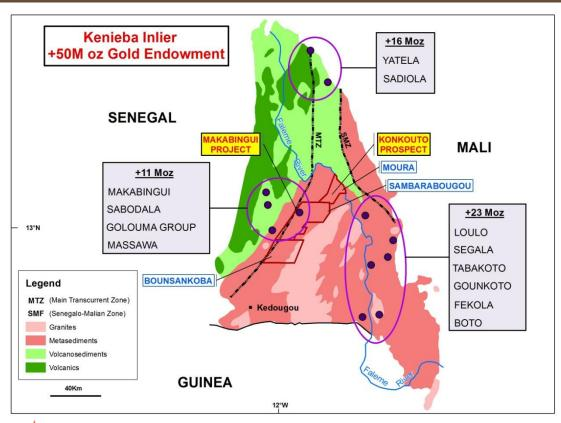
Professional Geologist with +20 years experience



SENEGAL, West Africa

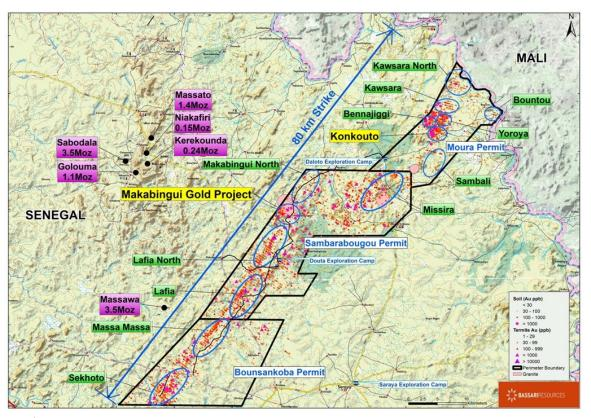


Regional Geology – Birimian Greenstone Belt



- Multiple gold deposits totalling +50M oz
- A geological setting known to host world class gold deposits throughout West Africa
- Sabodala Gold Operation (+3Moz) ~ 25km from Makabingui
- Massawa Gold Project
 (+3.5Moz) ~ 25km from
 Makabingui
 August| 2012

Bassari's Strategic Exploration Package



- 850km² under permit
- 80km strike length of major crustal shear zone
- Makabingui Gold Project
- Konkouto Gold Prospect
- 12 further Prospects
- 70% interest in 3 granted exploration permits



Flagship Makabingui Gold Project

Targeting +1M oz by end of 2012

- Drilling program confirms resource growth potential
- Continuity of mineralisation is confirmed and system remains open at depth, across and along strike
- Current program totals +20,000 metres (~80%) completed with resource drilling continuing
- Sample turnaround time improved with 65% of assay results received

Current Mineral Resource

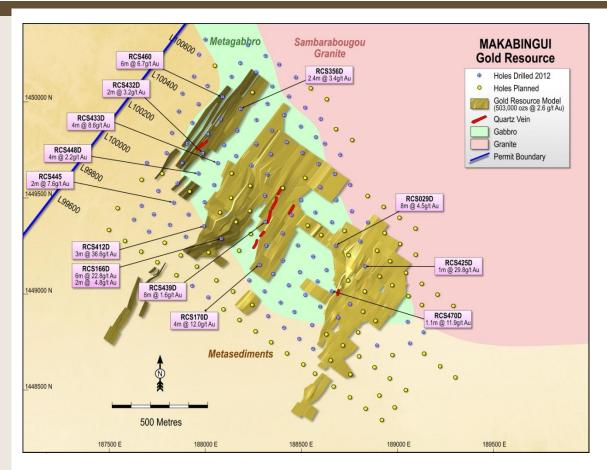
- 503,000 oz in 6.1 Mt @ 2.6 g/t gold (0.5 g/t cut off) Indicated and Inferred
- Defined to average vertical depth 115 metres
- Resource is part of a much larger system
- Excellent growth potential across/along strike and at depth
- Metallurgy points to high recovery, simple processing

| Resource | Cut off Au (g/t) | Tonnage (Mt) | Au (g/t) | Au (oz) |
|-----------|---------------------|-----------------|-------------|------------|
| Indicated | 0.5 | 2.7 | 3.8 | 328,000 |
| Inferred | 0.5 | 3.4 | 1.6 | 175,000 |
| Total | 0.5 | 6.1 | 2.6 | 503,000 |

Source: ASX Announcement 19 December 2011



Makabingui Gold Project



- High-grade results include:
 - 6m @ 22.8 g/t gold
 - 3m @ 36.6 g/t gold
 - 4m @ 8.7 g/t gold
 - 6m @ 6.7 g/t gold
- Abundant artisanal workings throughout the area

Konkouto Gold Prospect

- Limited RC & DD drilling program complete
- Visible gold seen in diamond core
- Mineralisation confirmed at depth with diamond drilling
- Strike length in excess of 600m and open in both directions
- Assay results returned include the following intercepts:

9m @ 11.5 g/t gold

50m @ 2.5 g/t gold

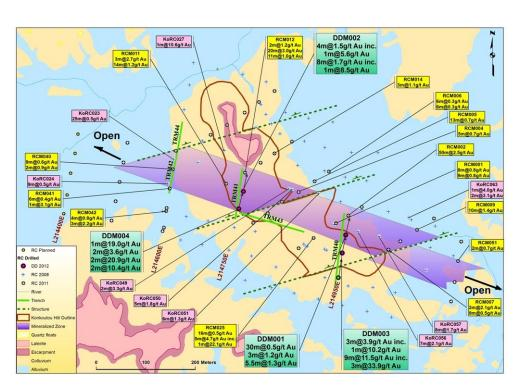
20m @ 3.0 g/t gold

5m @ 4.7g/t gold

3m @ 3.9 g/t gold

Independent geological review underway

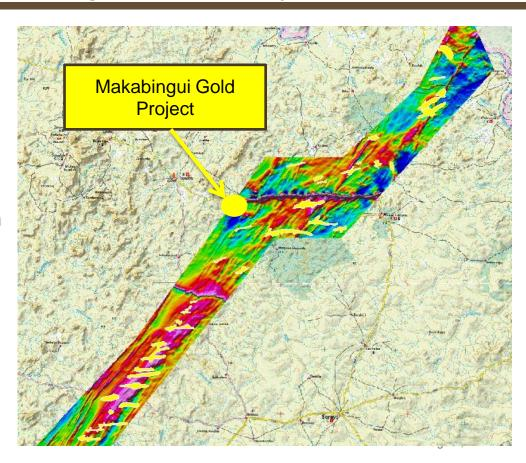




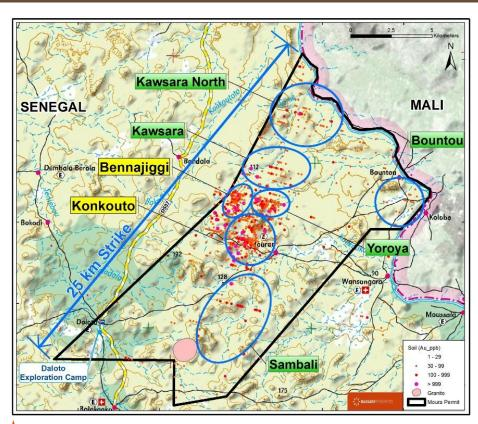
High Resolution Airborne Magnetic Survey

- Flying completed in June 2012
 - ~ 7,000 line-km flown
 - 40 metres ground clearance
 - 100 metre line spacing
- Geophysical interpretation on regional scale complete
- Numerous (+32) targets identified
- Next step to convert targets into prospects





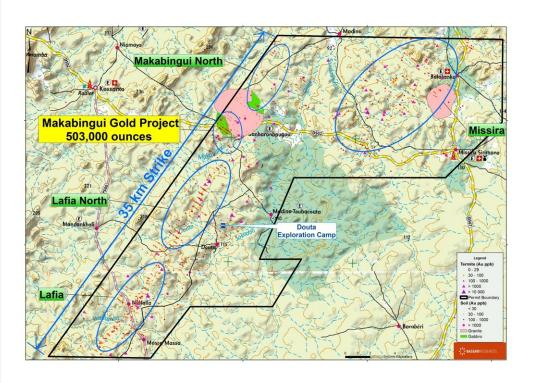
Regional Exploration - Moura Permit



- 25km strike 184km²
- Seven high-quality prospects
- Strong soil geochemistry
- New gold discovery at Konkouto
 - 50m @ 2.5g/t gold
 - 9m @ 11.5g/t gold
 - 5m @ 4.7g/t gold
 - 20m @ 3.0g/t gold
- Kawsara prospect trench results:
 - 5m @ 5.7g/t gold
 - 3m @ 3.4g/t gold



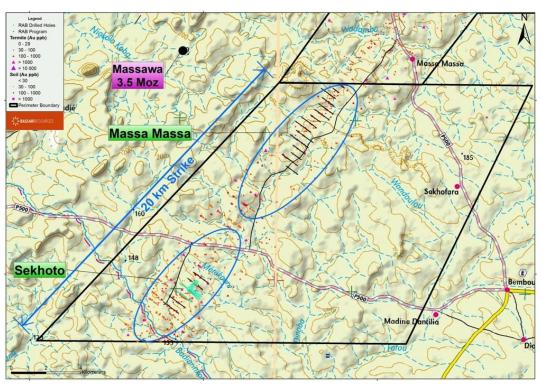
Regional Exploration - Sambarabougou Permit



- 35km strike 400 km²
- Four high-quality targets
- Strong geochemical anomalies
- Missira Prospect
 - Strong termite mound geochemistry
- Lafia North Prospect
 - Strong RAB intercepts: 8m @ 12g/t gold, 3m @ 12.2g/t gold, 12m @ 4.8g/t gold
 - Wide spaced RC follow-up: 2m @ 11.4g/t gold, 5m @ 2.0g/t gold, 8m @ 1.4g/t gold



Regional Exploration - Bounsankoba Permit



- 20km strike 268 km²
- Two high-quality prospects
- Strong geochemical anomaly
- Artisanal workings in the area
- Sekhoto Prospect well advanced
 - Significant RAB drilling results
 - 800 metres strike



Social Contribution



WATER





Employment

Roads & infrastructure

Skills development & transfer of knowledge





Growth Strategy for 2012

- Maximising gold resources
- High-priority resource drilling program at Makabingui in progress, to continue through 2012
- Konkouto Gold Prospect geological review
- Prioritise outcomes of high-resolution aeromagnetic survey
- Regional exploration advancing ongoing geochemical programs on Moura, Sambarabougou and Bounsankoba permits



Summary

- Well positioned in a significant gold region West Africa's Birimian Belt
- Proven success at Makabingui 503,000 oz already with resource growth potential confirmed
- Focused drilling program to expand Makabingui resources to +1M oz by end of 2012
- New Gold Discovery at Konkouto with independent geological review underway
- Regional exploration program advancing additional gold prospects
- Experienced Board and Management Team
- Visit us at Booth 125



Contact Information

Bassari Resources Limited

Level 17, 500 Collins Street

Melbourne, Victoria 3000

Telephone: +61 3 9614 0600

Facsimile: +61 3 9614 0550

Email: admin@bassari.com.au

Website: www.bassari.com.au

